



1.General Roy map c1750 – showing setting & strategic location of Dumbarton


# Solution States States Solution So

2. John Wood map 1818 – showing medieval development pattern along High Street and Cross Vennel and Leven Grove house across the river. The glass works are shown to the north-west. Riverside Church and burial ground, at the end of Kirk Vennel, is on the water edge.

### Historical development ·



7. View of High Street looking east to the Riverside Church c1890 (image courtesy of West Dumbarton Libraries & Cultural Services)




8. View from south over River Leven towards the town late-19th century

### Town character



16. I Clark's "The Town of Dumbarton" 1824 showing the glassworks (courtesy of National Library of Scotland)



17. New dock at Leven Shipyards at the foot of Castle rock from the north c1906 (courtesy of West Dumbarton Libraries & Cultural Services)





25. Early 19th century drawing showing the layout of Castle rock (courtesy of RCAHMS)



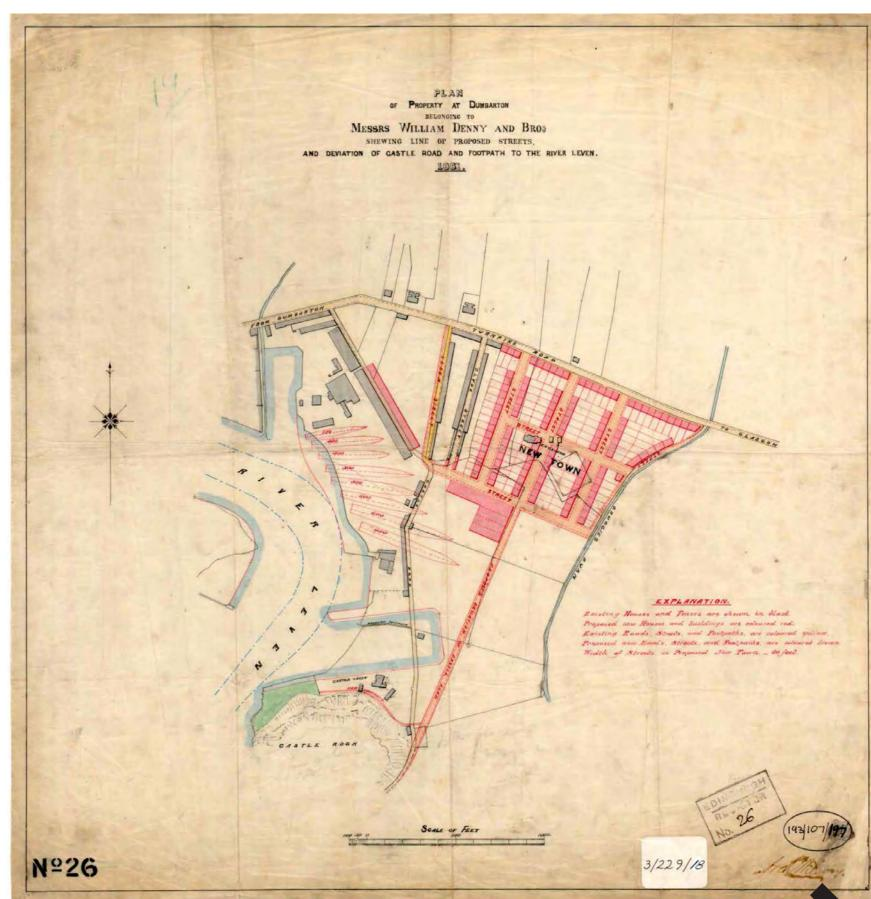
24. Late 17th Century view from Theatrum Scotiae, by Slezer, from the west across the River Leven. The Wallace Tower is prominent, to the left of the Old Entry. (courtesy of NLS)



# .... Dast



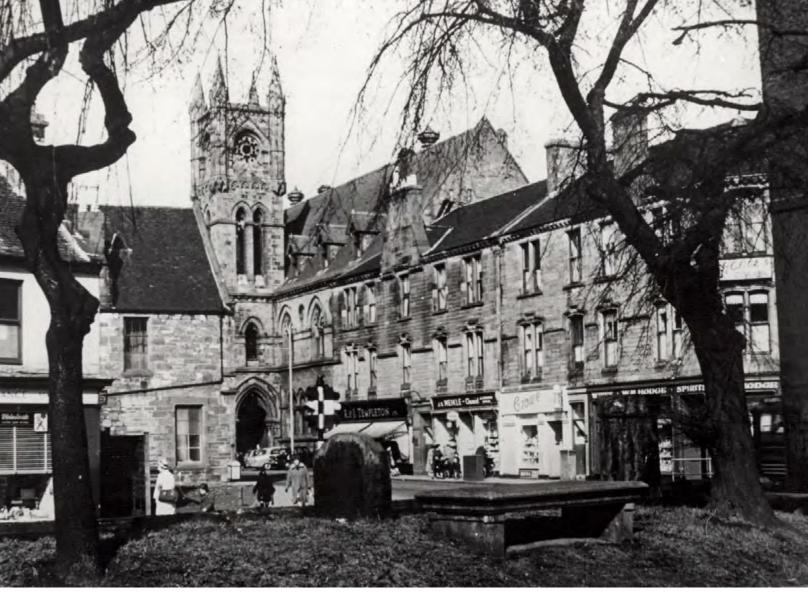
3. Ordnance Survey map 1864 – showing development by mid- 19th century including the railway line, rope factory & rope walk to the north, the Victoria Shipyards to the east and Castle Green at the foot of the rock.




4. Plan of proposed new tenements 1881 – by William Denny & Bros. around Knoxland House, showing proposed re-alignment of Castle Road and the footpath to River Leven at the foot of the rock. (courtesy of Historic Scotland Archive)




Rowing regatta on the River Leven c1907 (image courtesy of West Dumbarton Libraries & Cultural Services)



10. Upper Church Street from Old Parish Cemetery 1964 (image courtesy of West Dumbarton Libraries & Cultural Services) 11. Riverside Church in winter (courtesy of Jeremy Watson)



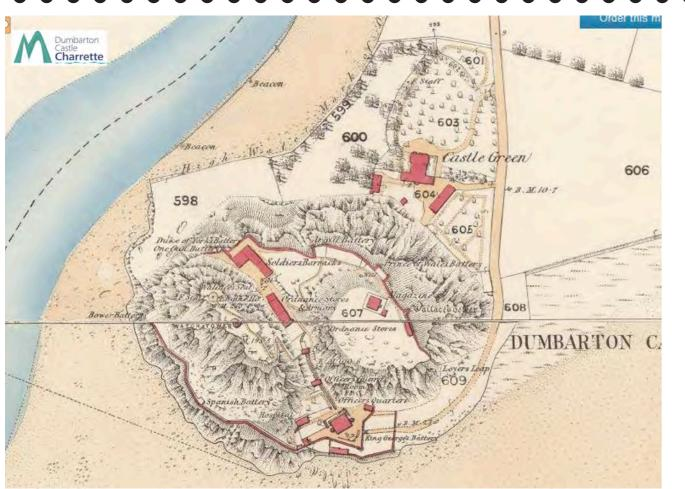
18. "Shamrock III" 1903- built at Dumbarton to race in the America's Cup (courtesy of the Scottish Maritime Museum)



19. First Denny-Mumford "helicopter" pre-1914 - showing the pilot sitting at the centre (courtesy of the Scottish Maritime Museum)



20. View of the Leven shipyard from the castle with Knoxland housing c1916 (courtesy of the Scottish Maritime Museum)



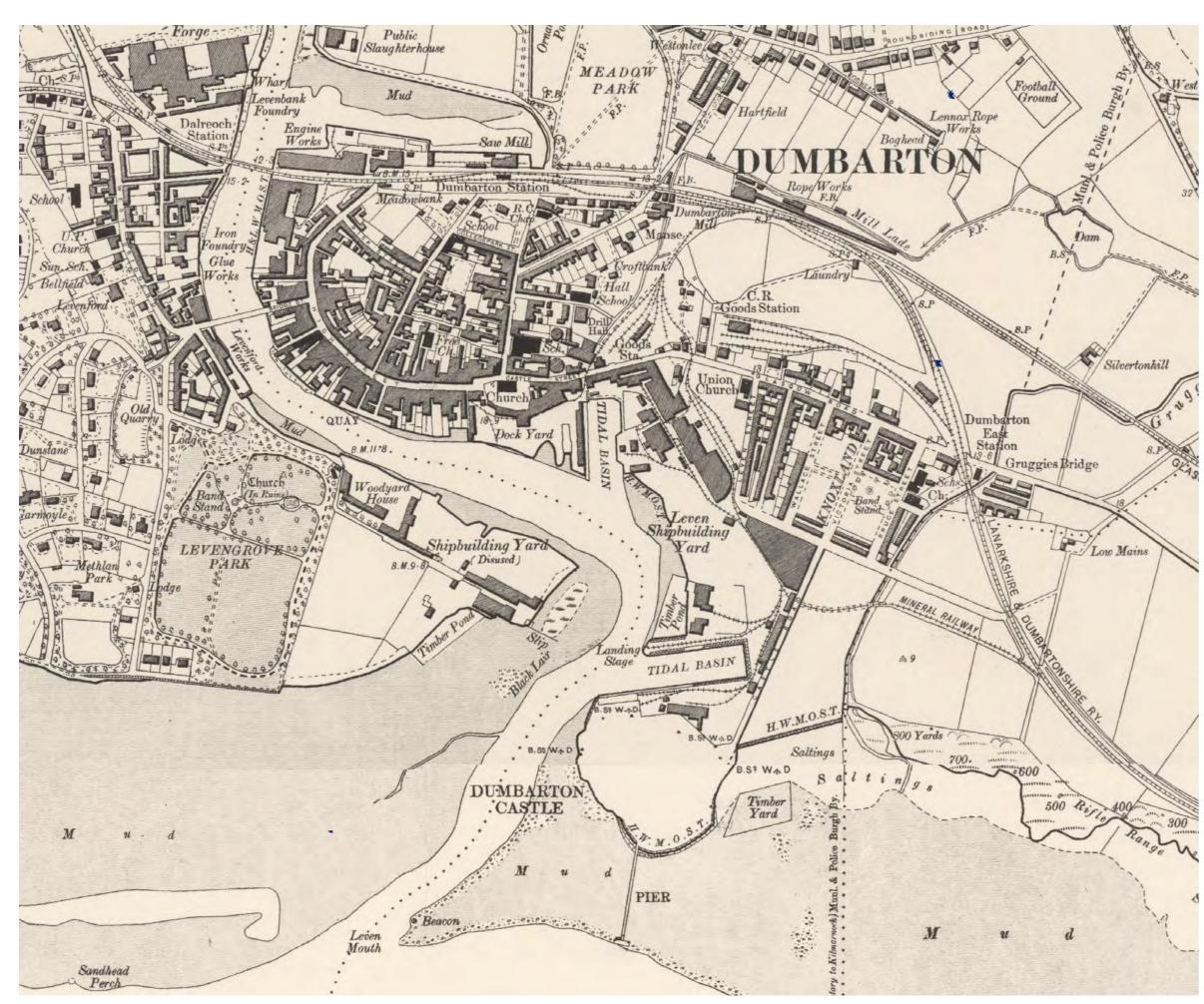
26. 1st edition large scale Ordnance Survey map surveyed 1860 – extract showing layout of buildings on Dumbarton rock with Castle Green to the north and the shoreline against the battery walls on the south.



27. Late 19th century view of Castle rock and pier, constructed in 1874. (source SCRAN)



## ...Dast




5. Ordnance Survey map 1898 - showing late 19th century urbanisation of the town centre, Leven shipyard with tidal basin at foot of Dumbarton Rock and Knoxland under construction.




6. Ordnance Survey map 1958 – showing extent of urbanisation by mid-20th century and the developing road network.



12. Dumbarton station platform mid-20th century



13. The esplanade and castle rock c1972 (image courtesy of West Dumbarton Libraries & Cultural Services)



All maps are reproduced with the permission of the National Library of Scotland.

14. View of Church Street looking south from Strathleven Place c1972 (image courtesy of West Dumbarton Libraries & Cultural Services)



21. Leven shipyard from the Castle rock c1934 (image courtesy of West Dumbarton Libraries & Cultural Services)




22. Aerial view of Blackburn Aircraft factory mid-20th century (courtesy of RCAHMS)



23. View over the Denny shipyard in 1963 showing Dumbarton rock. (courtesy of Historic Scotland)



28. Castle rock from south showing pier and wall of Pier gardens- early-20th century postcard. Dumbarton Corporation constructed the pier in 1874 and reclaimed land from the river to form an esplanade.



29. Aerial view of Dumbarton rock from the south c1963 – showing the industry including the distillery. (image courtesy of West Dumbarton Libraries & Cultural Services)