

TREE PRESERVATION ORDER REGISTER

May 2022

Trees and woodlands form an important component of both the urban and rural landscape in West Dunbartonshire. They contribute to the general appearance and amenity of the area, and their removal can therefore have a significant impact.

The Town and County Planning (Scotland) Act 1997 gives planning authorities the power to make a tree preservation order (TPO) in respect of trees or woodlands if it is considered to be in the interest of amenity. A TPO prohibits the cutting down, uprooting, topping, lopping, wilful damage or destruction of trees without the Council's consent.

There are 51 separate TPOs in place across West Dunbartonshire, covering over 365 hectares of woodland, individual trees and groups of trees. The first TPO was confirmed in West Dunbartonshire in the 1950s by Dunbartonshire County Council. This Register lists details of all the TPOs within West Dunbartonshire, by the authority which made the Order.

For further details about Tree Preservation Orders in West Dunbartonshire please contact:

Planning & Building Standards 16 Church Street Dumbarton G82 1OL.

Telephone: 0141 951 7930

Email: LDP@west-dunbarton.gov.uk

Note: this document does not apply to the Loch Lomond & The Trossachs National Park area.

TREE PRESERVATION ORDER REGISTER

May 2022

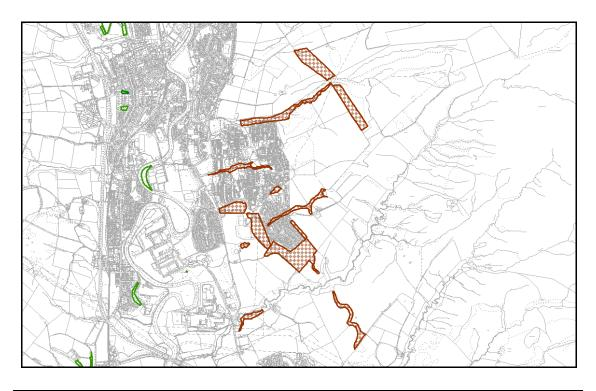
TPO	No.	Location	Year
DCC	2	Vale of Leven East	1952
DCC	12	Mirren Drive, Hardgate	1972
DCC	23	Overton Road/Smollet Road, Alexandria	1974
CBC	1	Glenhead Road, Clydebank	1972
CBC	2	Clydebank Golf Course	1974
DBC	1	Stirling Road, Dumbarton	1965
DBC	2	Dunmore, Dumbarton	1975
CDC	1	Braidfield School	1980
CDC	5	Kilpatrick Braes	1975
CDC	6	North Douglas St, John Knox St, North Bank St & Glasgow Rd	1980
CDC	7	Auchentoshan	1983
CDC	8	Duntocher House, Clydebank	1983
CDC	11	'Drums', Old Kilpatrick	1988
CDC	12	Dalnottar House, Old Kilpatrick	1988
CDC	13	'Glenlee', Risk Street, Dalmuir	1988
CDC	14	Dunholme House, Dalmuir	1989
CDC	15	Cochno Rd, Hardgate	1989
CDC	17	Roman Rd, Duntocher	1990
CDC	18	Mountblow	1993
CDC	19	Dumbarton Road, Dalmuir West	1993
CDC	20	`Dunclutha', Parkhall Rd	1993
CDC	21	Whitecrook, Clydebank	1993
CDC	22	16 Burncrooks Court, Clydebank	1994
CDC	23	Edinbarnet Home, Clydebank	1994
CDC	24	Cochno House Estate	1994
DDC	1	Milton	1975
DDC	2	Gavinburn, Bowling	1978
DDC	3	Riverside Church, Dumbarton	1977
DDC	6	Dillichip, Bonhill	1978
DDC	13	Riverside Inn Dalvait Road, Balloch	1986
DDC	14	Dalmoak, Renton	1983
DDC	19	Keil School, Dumbarton	1983
DDC	36	Dalguhurn, Renton	1987
DDC	37	Bellfield, Dumbarton	1987
DDC	38A	Barnhill, Milton	1988
DDC	43	Milton Brae, Milton	1990
DDC	49	Vale of Leven Industrial Estate	1995
DDC	54	Convent of Notre Dame, Dumbarton	1994
WDC	1	Methlan Park, Dumbarton	1998
WDC	2	Dumbuck Bowling Club, Dumbarton	1998
WDC	3	'Craigard', Upper Bridge St, Alexandria	1998
WDC	4	Levenbank Terrace, Jamestown	2002
WDC	5	Vale of Leven Hospital, Alexandria	2002
WDC	6	Round Riding Road, Dumbarton	2002
WDC	7	Auchentoshan Woods, Clydebank	2002
WDC	8	Cables Drive, Dalmonach	2007
WDC	9	Overtoun Avenue and Silverton Avenue, Dumbarton	2008
WDC	10	Islay Kerr House & 12 Kirkton Road, Dumbarton	2003
WDC	11	Edinbarnet Wood	2010
WDC	12	Rockbank Place, Hardgate	2010
WDC	13	Brucehill Cliffs, Dumbarton	2021

- Tree preservation orders approved by County Council of Dumbartonshire (DCC). 1947 15th May 1975
- Tree preservation orders approved by Clydebank Burgh Council (CBC). 1947 – 15th May 1975
- Tree preservation orders approved by Dumbarton Burgh Council (DBC). 1947 – 15th May 1975
- Tree preservation orders approved by Clydebank District Council (CDC). 15th May 1975 1st April 1996
- Tree preservation orders approved by Dumbarton District Council (DDC). 15th May 1975 – 1st April 1996
- Tree preservation orders approved by West Dunbartonshire Council (WDC).

 1st April 1996 Present

Dumbarton County Council TPO 2

Tree Preservation Order No.2 - Registered by Dumbarton County Council		
Name	Vale of Leven, East	
Date of Execution	4 th May 1951	
Date of Confirmation	20 th February 1952	
Land Affected	Bonhill East, includes Broomhill and Beechwood	
Area Affected	28.36 ha	
Tree Species	Various	



DCCTPO1 Scale 1:20000	OS Ref: NS 407 8NE
-----------------------	--------------------

Dumbarton County Council TPO 12

Tree Preservation Order No.12 - Registered by Dumbarton County Council		
Name	Mirren Drive, Hardgate	
Date of Confirmation	28 th May 1972	
Land Affected	Trees to the west of Mirren Drive and North of	
	Craigielea Road, Hardgate	
Area Affected	3.86 ha	
Tree Species	Various	



DDCTPO12 Scale 1:2500 OS Ref: NS 487 3SE
--

Dumbarton County Council TPO 23

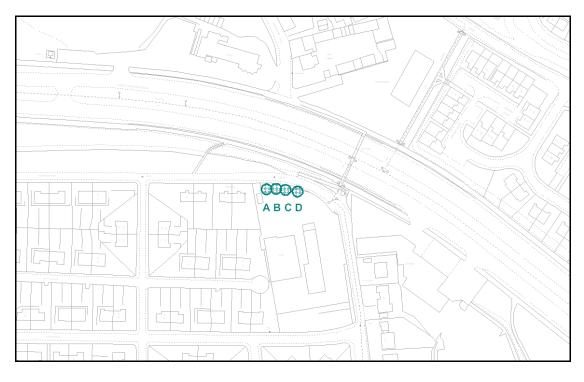
Tree Preservation Order No.23 - Registered by Dumbarton County Council		
Name	Overton Road/Smollett Street, Alexandria.	
Date of Execution	25 th September 1974	
Date of Confirmation	24 th December 1974	
Land Affected	Overton Road, Smollett Street, Gardens of 'Carmirdal' (formally 'Alvor') and 'Rowanlea' (formally 'Stelrnost'), Alexandria	
Area Affected	1378.48 m²	
Tree Species	Various	



DCCTPO23	Scale 1:1000	OS Ref: NS 387 9NE
----------	--------------	--------------------

Clydebank Burgh Council TPO 1

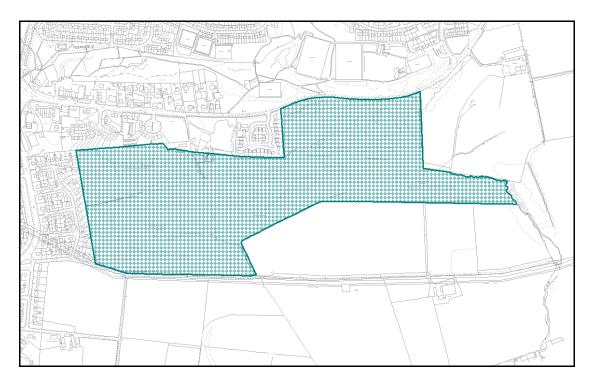
Tree Preservation Order No.1 - Registered by Clydebank Burgh Council		
Name	Glenhead Road, Clydebank	
Date of Confirmation	17 th October 1972.	
Land Affected	Land to East of 9 Glenhead Road containing 4 no. trees	
Area Affected		
Tree Species	A: Lime, B: Beech, C: Oak, D: Lime	



CBCTPO1	Scale 1:1250	OS Ref: NS 497 2SW

Clydebank Burgh Council TPO 2

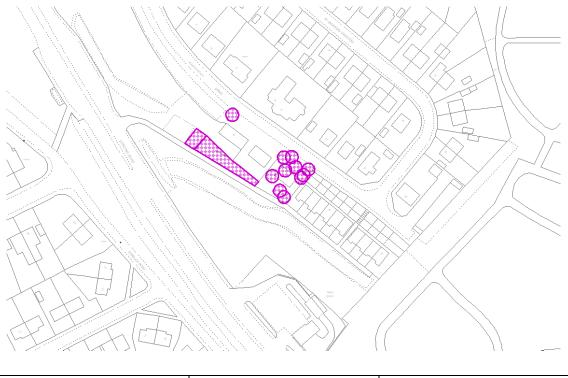
Tree Preservation Order No.2 - Registered by Clydebank Burgh Council		
Name	Clydebank Golf Course	
Date of Confirmation	11 th February 1974	
Land Affected	Clydebank District Golf Course, south of the A810	
Area Affected	76.19 ha	
Tree Species	Various	



CBCTPO2	Scale 1:5000	OS Ref: NS 507 2NE

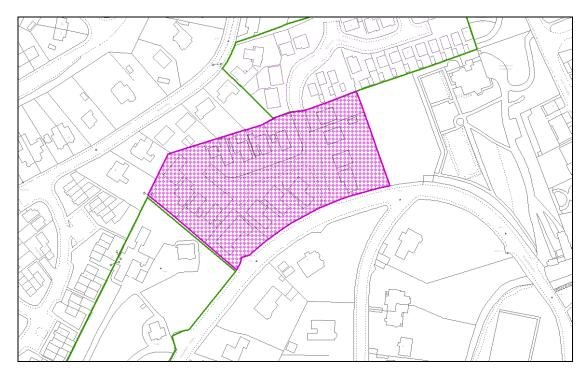
Dumbarton Burgh Council TPO 1

Tree Preservation Order No.1 - Registered by Dumbarton Burgh Council		
Name	Stirling Road, Dumbarton	
Date of Execution	4 th May 1965	
Date of Confirmation	2 nd July 1965	
Land Affected	11 no. individual trees and 2 no. areas between	
	Mansewood Drive and Stirling Road, Dumbarton	
Area Affected	303.87 m ²	
Tree Species	Various	



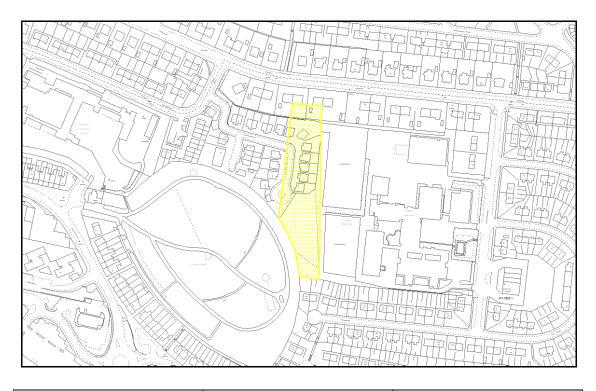
Dumbarton Burgh Council TPO 2

Tree Preservation Order No.2 - Registered by Dumbarton Burgh Council		
Name	Dunmore, Dumbarton	
Date of Confirmation	8 th October 1975	
Land Affected	Gardens of Helenslee Court (formally Dunmore),	
	Helenslee Road, Kirktonhill, Dumbarton.	
Area Affected	1.05 ha	
Tree Species	Various	



DBCTPO2	Scale 1:1250	OS Ref: NS 387 5SE
	0.000	00:10:110 00:00=

Tree Preservation Order No.1 - Registered by Clydebank District Council		
Name	Braidfield School	
Date of Confirmation	4 th February 1980	
Land Affected	West of Braidfield School playing fields; north of	
	Kilbowie cemetery	
Area Affected	6846.4 m ²	
Tree Species	Various	



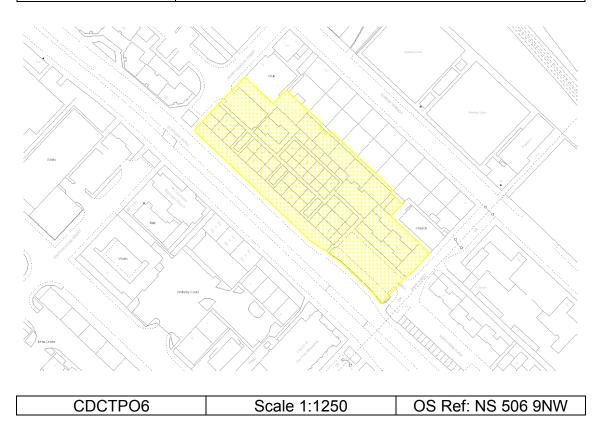
CDCTPO1 Scale 1:2000 OS Ref: NS 507 0NW

Tree Preservation Order No.5 - Registered by Clydebank District Council		
Name	Kilpatrick Braes	
Date of Confirmation	19 th September 1975	
Land Affected	Kilpatrick Braes, lying north of Great Western Road and west of Gavinburn Farm. Includes areas previously designated as Clydebank District Council TPO4.	
Area Affected	49.09 ha	
Tree Species	Various	

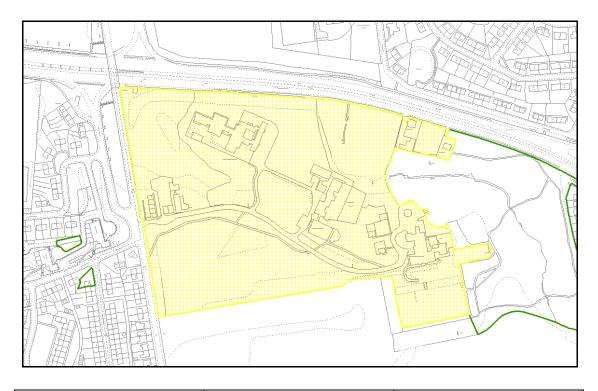


CDCTPO5	Scale 1:7500	OS Ref: NS 467 3NW

Tree Preservation Order No.6 - Registered by Clydebank District Council		
Name	North Douglas St, John Knox St, North Bank St & Glasgow Rd.	
Date of Confirmation	1 st July 1980	
Land Affected	Trees within the boundary of North Douglas St, John Knox St, North Bank St & Glasgow Rd.	
Area Affected	6464.47 m ²	
Tree Species	Various	



Tree Preservation Order No.7 - Registered by Clydebank District Council		
Name	Auchentoshan	
Date of Confirmation	4 th August 1983	
Land Affected	Trees within the grounds of Auchentoshan School and	
	Auchentoshan Occupational Centre	
Area Affected	11.35 ha	
Tree Species	Various	



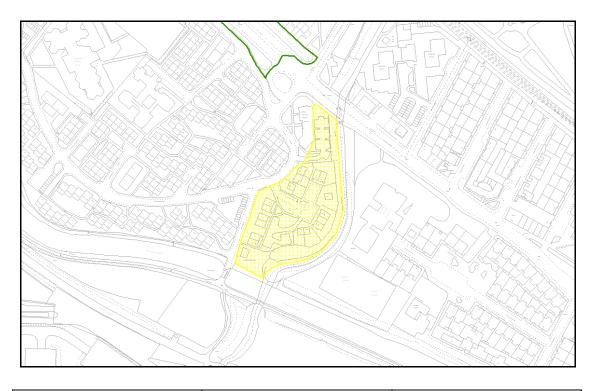
CDCTP07	Scale 1:2000	OS Ref: NS 487 2NW

Tree Preservation Order No.8 - Registered by Clydebank District Council		
Name	Duntocher House	
Date of Confirmation	24 th October 1983	
Land Affected	Trees to the north of Old Mill Road and west of Roman	
	Road, Duntocher	
Area Affected	1.22 ha	
Tree Species	Various	



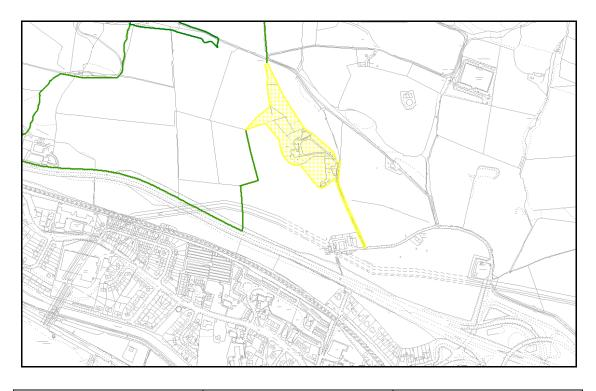
CDCTPO8	Scale 1:1250	OS Ref: NS 497 2NW

Tree Preservation Order No.9/10/14 - Registered by Clydebank District Council		
Name	Dunholme House, Dalmuir	
Date of Confirmation	14 th December 1984 / 9 th August 1984 / 27 th April 1989	
Land Affected	Trees east of Farm Road and Durban Avenue, Dalmuir; south of Dumbarton Road	
Area Affected	1.14 ha	
Tree Species	Various	



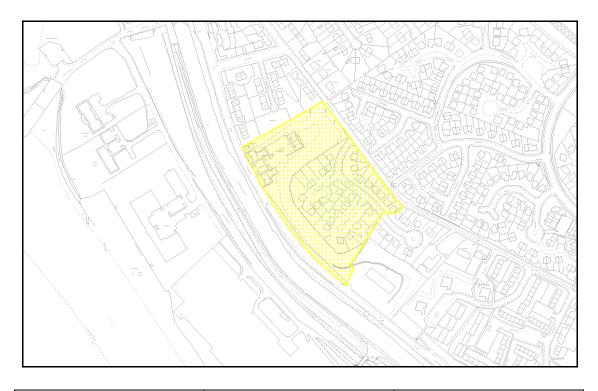
CDCTPO9/10/14	0/14 Scale 1:2000 OS Ref: NS 477 1S	CTPO9/10/14	CDC	
---------------	-------------------------------------	-------------	-----	--

Tree Preservation Order No.11 - Registered by Clydebank District Council	
Name	'Drums', Old Kilpatrick
Date of Confirmation	25 th March 1988
Land Affected	Trees surrounding 'Drums', Old Kilpatrick, north west of
	Mount Pleasant Farm
Area Affected	2.78 ha
Tree Species	Various



CDCTPO11 Scale 1:5000 OS Ref: NS 467 3NE
--

Tree Preservation Order No.12 - Registered by Clydebank District Council	
Name	Dalnottar House, Old Kilpatrick
Date of Confirmation	8 th August 1988
Land Affected	6 no. trees within the grounds of Dalnottar House, Old Kilpatrick
Area Affected	2.72 ha
Tree Species	4 no. Elm & 2 no. Birch trees



CDCTPO12 Scale 1:2500 OS Ref: NS 467 2SE
--

Tree Preservation Order No.13 - Registered by Clydebank District Council	
Name	'Glenlee', Risk St, Dalmuir
Date of Confirmation	7 th November 1988.
Land Affected	Trees within grounds of 'Glenlee', Risk Street
Area Affected	1229.15 m ²
Tree Species	Various



CDCTPO13	Scale 1:1000	OS Ref: NS 487 1NE

Tree Preservation Order No.15 - Registered by Clydebank District Council		
Name	Glasgow Road & Cochno Road, Hardgate	
Date of Confirmation	27 th April 1989.	
Land Affected	Trees at Glasgow Road and Cochno Road; Goldenhill	
	Public House Car Park	
Area Affected	1310.34 m ²	
Tree Species	Various	



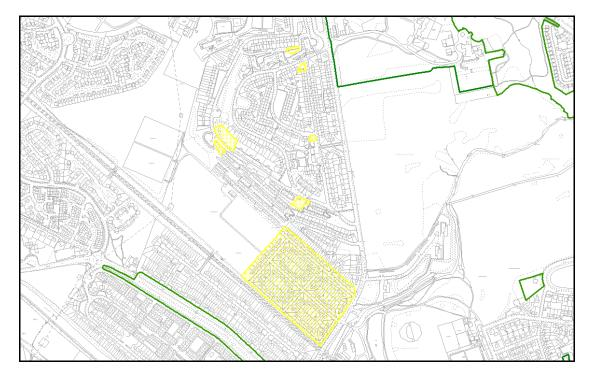
CDCTPO15	Scale 1:1000	OS Ref: NS 497 2NE

Tree Preservation Order No.17 - Registered by Clydebank District Council		
Name	Roman Road, Duntocher	
Date of Confirmation	12 th February 1990	
Land Affected	Trees to the north of 'Woodend' and south of Trinity	
	Parish Church Manse, Roman Road	
Area Affected	1062.34 m ²	
Tree Species	Various	



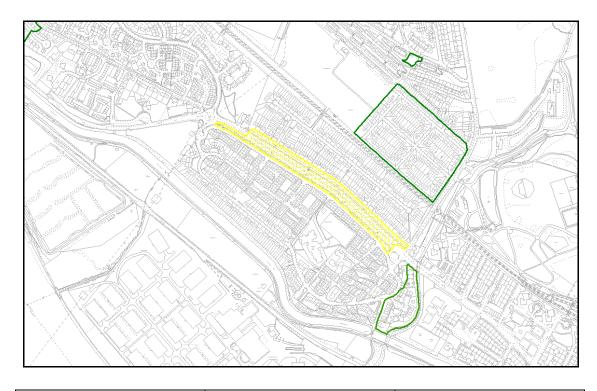
CDCTPO17	Scale 1:1250	OS Ref: NS 497 2NW
----------	--------------	--------------------

Tree Preservation Order No.18 - Registered by Clydebank District Council		
Name	Mountblow	
Date of Confirmation	26 th March 1993	
Land Affected	Trees at 5 sites in Mountblow: A. Mountblow House, Melbourne Avenue B. Junction of Melbourne Avenue & Salisbury Place C. Driveway of Montreal House D. Garden of No. 85 Kimberley Street	
	E. Garden of No. 47 Kimberley Street, corner of Hobart Crescent F. Area covering Myrtle Road, Lilac Avenue, Cedar	
	Avenue, Pine Road & Laurel Avenue (includes 2 no. trees previously designated as Clydebank District Council TPO16 - Cedar Avenue, Dalmuir).	
Area Affected	5.28 ha	
Tree Species	Various	



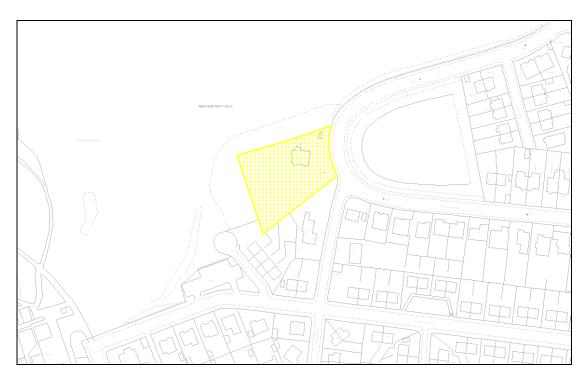
CDCTPO18	CDCTPO18	Scale 1:5000	OS Ref: NS 477 2SE
----------	----------	--------------	--------------------

Tree Preservation Order No.19 - Registered by Clydebank District Council		
Name	Dalmuir West	
Date of Confirmation	12 th March 1993	
Land Affected	Trees along Dumbarton Road from Dalnottar Park roundabout to Mountblow Road junction	
Area Affected	2.33 ha	
Tree Species	Various	



CDCTPO19 Scale 1:5000 OS Ref: NS 477 1NE
--

Tree Preservation Order No.20 - Registered by Clydebank District Council		
Name	'Dunclutha', Parkhall Road	
Date of Confirmation	12 th March 1993	
Land Affected	Trees within the grounds of 'Dunclutha', Parkhall Road	
Area Affected	2775.84 m ²	
Tree Species	Various	

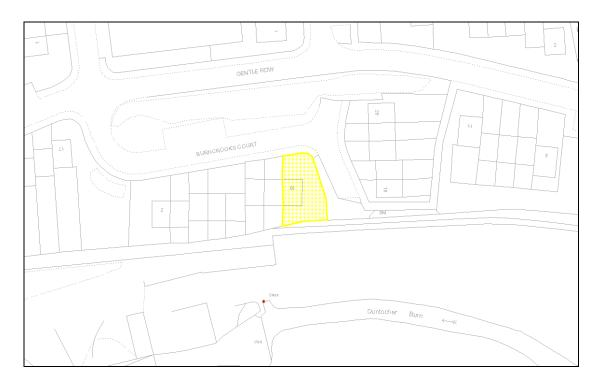


CDCTPO20	Scale 1:1250	OS Ref: NS 487 1NE
----------	--------------	--------------------

Tree Preservation Orde	er No.21 - Registered by Clydebank District Council
Name	Whitecrook
Date of Confirmation	7 th April 1993
Land Affected	Trees along various roads in Whitecrook and the grounds of Whitecrook Nursery: Abbott Crescent, Aberconway Street, Andrew Drive, Barns Street, Bell Street, Cochno Street, East Barns Street, Flemming Avenue, Johnston Avenue, McDonald Crescent, McGregor Street, Millbrae Crescent, Mill Road, Taylor Street & White Street
Area Affected	6.11 ha
Tree Species	Various

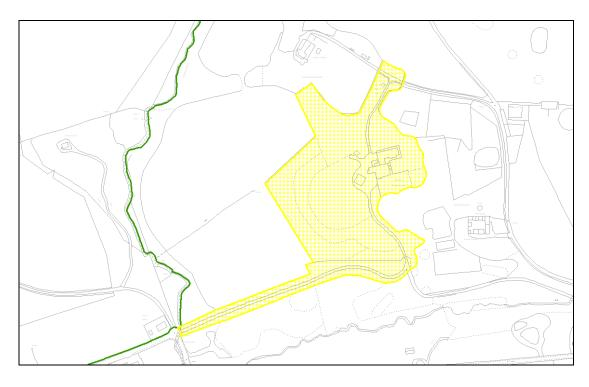


Tree Preservation Order No.22 - Registered by Clydebank District Council		
Name	16 Burncrooks Court	
Date of Confirmation	14 th July 1994	
Land Affected	1 no. Sycamore tree within the boundary of 16	
	Burncrooks Court	
Area Affected	197.94 m ²	
Tree Species	Sycamore	



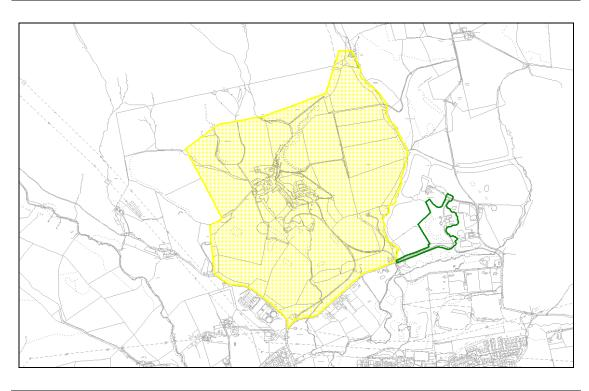
CDCTPO22	Scale 1:500	OS Ref: NS 487 2NE

Tree Preservation Order No.23 - Registered by Clydebank District Council		
Name	Edinbarnet Home	
Date of Confirmation	28 th June 1994	
Land Affected	Trees within the grounds of Edinbarnet Nursing Home	
Area Affected	4.15 ha	
Tree Species	Various	



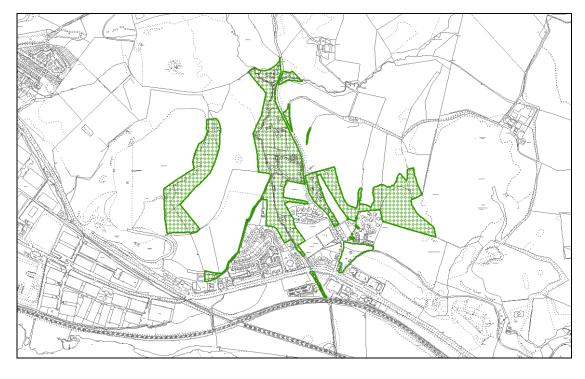
CDCTPO23	Scale 1:2500	OS Ref: NS 507 4SE
----------	--------------	--------------------

Tree Preservation Order No.24 - Registered by Clydebank District Council		
Name	Cochno House Estate	
Date of Confirmation	28 th June 1994	
Land Affected	Area of trees of various species located on the Cochno	
	House Estate, Old Kilpatrick	
Area Affected	109.25 ha	
Tree Species	Various	



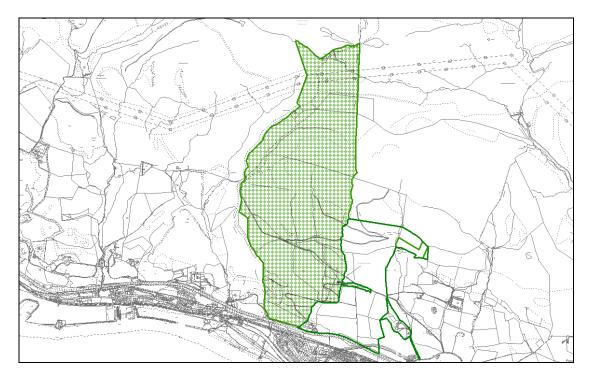
CDCTPO24	Scale 1:10000	OS Ref: NS 497 4SE

Tree Preservation Order No.1 - Registered by Dumbarton District Council		
Name	Milton	
Date of Execution	25 th June 1975	
Date of Confirmation	16 th October 1975	
Land Affected	7 Areas around Milton as well as 10 individual trees	
	around Milton Hill and Sturgan House	
Area Affected	18.85 ha	
Tree Species	Various	



DDCTPO1	Scale 1:7500	OS Ref: NS 427 4NE
DDOILOI	Ocalc 1.7 500	OO NOI. NO TET TINE

Tree Preservation Order No.2 - Registered by Dumbarton District Council		
Name	Gavinburn, Bowling	
Date of Execution	26 th May 1976	
Date of Confirmation	13 th January 1978	
Land Affected	Gavinburn Farm, Bowling. Area stretching from A82 in	
	the south to Loch Humphrey in the north.	
Area Affected	15.12 ha	
Tree Species	Various	



DDCTPO2	Scale 1:15000	OS Ref: NS 477 5NE

Tree Preservation Order No.3 - Registered by Dumbarton District Council		
Name	Riverside Church, Dumbarton	
Date of Execution	25 th August 1976	
Date of Confirmation	28 th June 1977	
Land Affected	Grounds of Riverside Church, High Street & Castle	
	Street, Dumbarton	
Area Affected	3070.43 m ²	
Tree Species	Various	



Tree Preservation Order No.6 - Registered by Dumbarton District Council		
Name	Dillichip, Bonhill	
Date of Confirmation	27 th June 1978	
Land Affected	Area east of the Warehouses on the Leven Meander, Dillichip Loan, Bonhill.	
Area Affected	1.12 ha	
Tree Species	Various	



DDCTPO6	Scale 1:2000	OS Ref: NS 397 9SW
	0.000=0.0	

Tree Preservation Order No.13 - Registered by Dumbarton District Council		
Name	Riverside Inn, Dalvait Road, Balloch	
Date of Execution	25 th March 1986	
Date of Confirmation	24 th June 1986	
Land Affected	Grounds of the former Lennoxbank Hotel, Dalvait	
	Road, Balloch	
Area Affected	688.91 m ²	
Tree Species	Various	



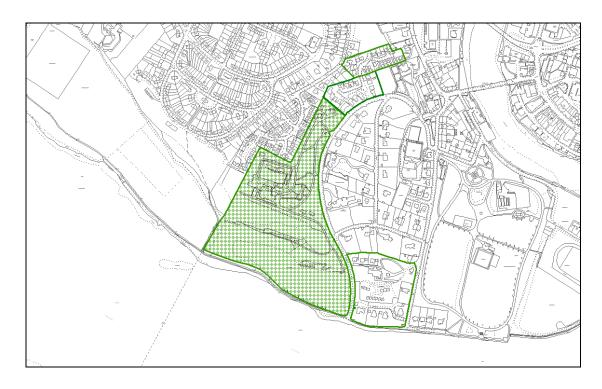
DDCTPO13	Scale 1:1250	OS Ref: NS 398 1SW

Tree Preservation Order No.14 - Registered by Dumbarton District Council		
Name	Dalmoak	
Date of Execution	27 th September 1983	
Date of Confirmation	29 th December 1983	
Land Affected	Trees along driveway to Dalmoak House, Renton	
	Road, Dumbarton	
Area Affected	1.68 ha	
Tree Species	Various	



DDCTPO14	Scale 1:2500	OS Ref: NS 387 6NW

Tree Preservation Order No.19 - Registered by Dumbarton District Council		
Name	Keil School, Dumbarton	
Date of Execution	23 rd February 1982	
Date of Confirmation	29 th December 1983	
Land Affected	Trees within the grounds of Keil School, Dumbarton	
Area Affected	11.30 ha	
Tree Species	Various	



DDCTPO19	Scale 1:5000	OS Ref NS387 5SE

Tree Preservation Order No.36 - Registered by Dumbarton District Council			
Name	Dalquhurn, Renton		
Date of Confirmation	22 nd October 1986		
Land Affected	Trees along western boundary of Dalquhurn Trading		
	Estate, Renton		
Area Affected	7304.05 m ²		
Tree Species	Various		



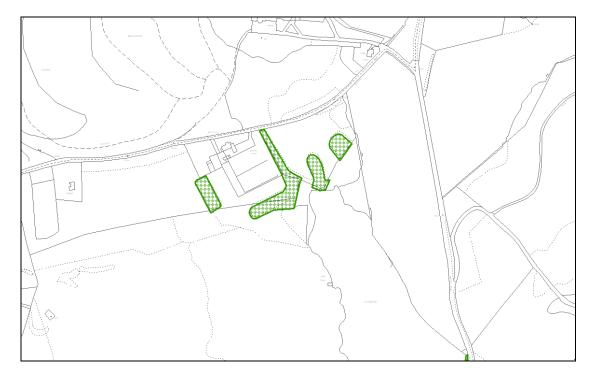
DDCTPO36	Scale 1:2000	OS Ref: NS 387 7NE
----------	--------------	--------------------

Tree Preservation Order No.37 - Registered by Dumbarton District Council		
Name	Bellfield, Dumbarton	
Date of Confirmation	22 nd July 1987	
Land Affected	Trees within the garden grounds of 37 & 37A Oxhill	
	Road, 19-25 (odd nos. only) and 20-54 (even nos. only)	
	Helenslee Crescent, Dumbarton	
Area Affected	8683.68 m ²	
Tree Species	Various	



DDCTPO37	Scale 1:1250	OS Ref: NS 387 5SE

Tree Preservation Orde	er No.38A - Registered by Dumbarton District Council
Name	Barnhill, Milton
Date of Confirmation	3 rd March 1988
Land Affected	4 areas encompassing 40 no. Scots Pine trees at Barnhill, Milton Brae, Milton: A: Scots Pine nos. 1-7 B: Scots Pine nos. 9-30 C: Scots Pine nos. 31-34 D: Scots Pine nos. 35-40 Supersedes Dumbarton District Council TPO No. 38
Area Affected	4663.69 m ²
Tree Species	Scots Pine



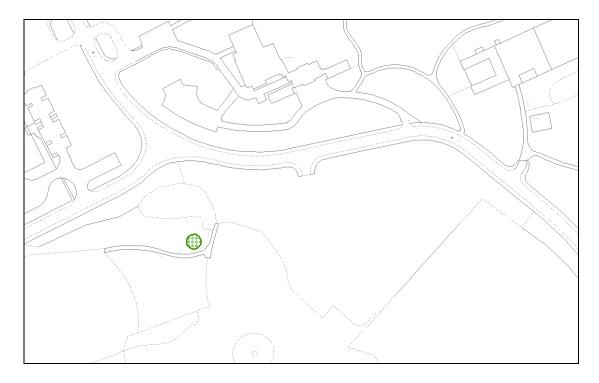
DDCTPO38A	Scale 1:2500	OS Ref: NS 427 5SW
-----------	--------------	--------------------

Tree Preservation Order No.43 - Registered by Dumbarton District Council		
Name	Milton Brae, Milton	
Date of Execution	31 st August 1990	
Date of Confirmation	29 th November 1990	
Land Affected	Trees at Milton Brae & Milton Hill, Milton	
Area Affected	7734.87 m²	
Tree Species	Various	



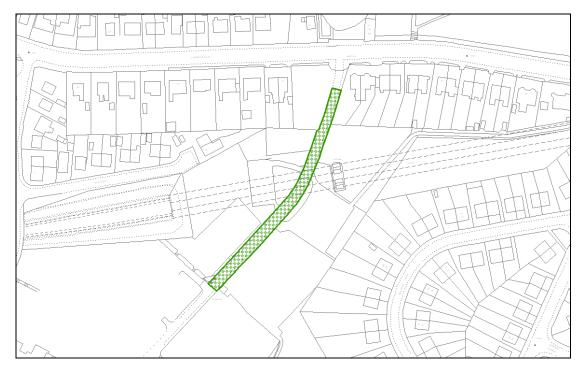
DDCTPO43	Scale 1:1250	OS Ref: NS 427 4SE

Tree Preservation Order No.49 - Registered by Dumbarton District Council		
Name	Vale of Leven Industrial Estate, Bonhill	
Date of Execution	11 th May 1995	
Date of Confirmation	13 th July 1995	
Land Affected	Single Pollarded Sessile Oak situated south–west of Strathleven House, Vale of Leven Industrial Estate, Bonhill	
Area Affected		
Tree Species	Sessile Oak	



DDCTPO49	Scale 1:1250	OS Ref: NS 397 7NE

Tree Preservation Order No.54 - Registered by Dumbarton District Council		
Name	Convent of Notre Dame, Dumbarton	
Date of Execution	25 th November 1993	
Date of Confirmation	19 th April 1994	
Land Affected	Avenue of trees on approach road to the Convent of	
	Notre Dame, Cardross Road, Dumbarton	
Area Affected	1230.4 m²	
Tree Species	Various	



DDCTPO54	Scale 1:1250	OS Ref: NS 387 5NW

Tree Preservation Order No.1 - Registered by West Dunbartonshire Council		
Name Methlan Park, Dumbarton		
Date of Confirmation	15 th April 1998	
Land Affected	Methlan Park, adjacent to Kirkhill conservation area	
Area Affected	3.04 ha	
Tree Species	Various	



WDCTPO1	Scale 1:2000	OS Ref: NS 387 4NE
---------	--------------	--------------------

Tree Preservation Order No.2 - Registered by West Dunbartonshire Council		
Name	Dumbuck Bowling Club, Dumbarton	
Date of Confirmation	21 st January 1998	
Land Affected	Oak trees to the south and west of Dumbuck Bowling	
	Club, Dumbarton	
Area Affected	2863.13 m ²	
Tree Species	Oak	



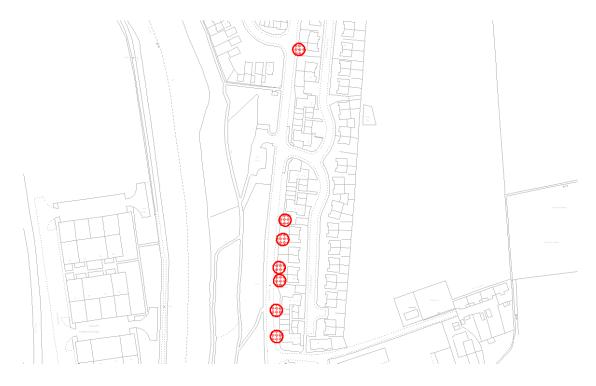
WDCTPO2	Scale 1:1250	OS Ref: NS 417 4NW

Tree Preservation Order No.3 - Registered by West Dunbartonshire Council		
Name	'Craigard', Upper Bridge Street, Alexandria	
Date of Confirmation	22 nd April 1998	
Land Affected	Mature trees on the northern and eastern boundaries of	
	Craigard, Upper Bridge Street, Alexandria	
Area Affected	2481.2 m ²	
Tree Species	Oak	



WDCTPO3	Scale 1:1250	OS Ref: NS 387 9NE
---------	--------------	--------------------

Tree Preservation Order No.4 - Registered by West Dunbartonshire Council		
Name	Levenbank Terrace	
Date of Confirmation	12 th June 2002	
Land Affected	Seven individual trees along North Main Street to the	
	west of Levenbank Terrace, Jamestown	
Tree Species	4 no. Common Lime, 3 no. Sycamore	



WDCTPO4	Scale 1:1500	OS Ref: NS 398 1SE

Tree Preservation Order No.5 - Registered by West Dunbartonshire Council		
Name	Vale of Leven Hospital	
Date of Confirmation	12 th June 2002	
Land Affected	Grounds within the Vale of Leven Hospital, Alexandria.	
	A number of mature trees	
Area Affected	3.52 ha	
Tree Species	Larch, Spruce, Oak, Beech, Ash, Scots Pine, Lime,	
	Sycamore and Horse Chestnut	

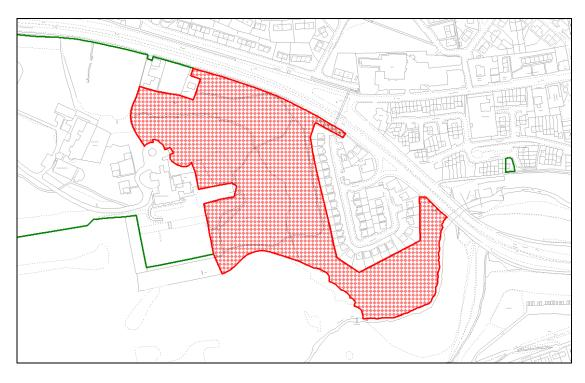


Tree Preservation Order No.6 - Registered by West Dunbartonshire Council		
Name	Round Riding Road, Dumbarton	
Date of Execution	19 th June 2002	
Date of Confirmation	27 th June 2002	
Land Affected	Trees at the north end of the grounds of Rose Cottage,	
	59 Round Riding Road, Dumbarton	
Area Affected	185.03 m ²	
Tree Species	Sycamore and Birch	



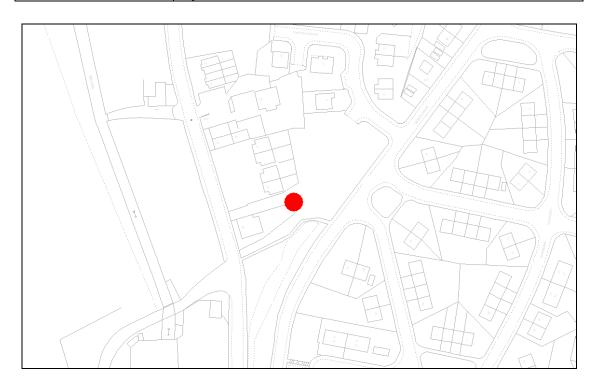
WDCTPO6	Scale 1:500	OS Ref: NS 398 1SE
	00010 11000	001101110000100

Tree Preservation Order No.7 - Registered by West Dunbartonshire Council		
Name	Auchentoshan Woods, Clydebank	
Date of Execution	12 th June 2002	
Date of Confirmation	5 th November 2002	
Land Affected	Substantial woodland area south of the A82 in	
	Clydebank, east of Auchentoshan Estate (separately	
	covered by CDCTPO7)	
Area Affected	5.71 ha²	
Tree Species	Various native species	



WDCTPO7	Scale 1:2500	OS Ref: NS 487 2NE

Tree Preservation Order No.8 - Registered by West Dunbartonshire Council		
Name	Cables Drive, Dalmonach	
Date of Confirmation	29 th August 2007	
Land Affected	Large sycamore on the boundary between 65 Main	
	Street Bonhill and 1 Oakfield Drive Bonhill, Alexandria	
Tree Species	Sycamore	



Tree Preservation Order No.9 - Registered by West Dunbartonshire Council		
Name	Overtoun Avenue and Silverton Avenue, Dumbarton	
Date of Execution	24 th January 2008	
Date of Confirmation	9 th May 2008	
Land Affected	36 no. trees lining either side of Overtoun Avenue and Silverton Avenue, positioned on the narrow grass verge between the footpath and the highway.	
Tree Species	Predominately mature <i>prunus avium</i> (Wild Cherry) and betula pendula (Silver Birch)	



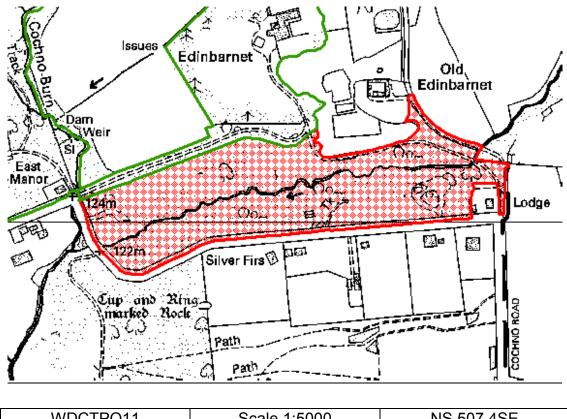
WDCTPO9	Scale 1:2500	OS Ref: NS 407 5SE

Tree Preservation Order No.10 - Registered by West Dunbartonshire Council		
Name	Islay Kerr House and 12 Kirkton Road, Dumbarton	
Date of Confirmation	20 th November 2003	
Land Affected	Grounds of Islay Kerr House and 12 Kirkton Road, Dumbarton 0.97 ha Various	
Area Affected		
Tree Species		



WDCTDO10	Caala 4:4050	NC 207 FCF
WDCTPO10	Scale 1:1250	NS 387 5SE

Tree Preservation Order No.11 - Registered by West Dunbartonshire Council		
Name	Name Edinbarnet Wood	
Date of Execution	26 th May 2010	
Date of Confirmation	7 th September 2010	
Land Affected	Edinbarnet Wood, Cochno Road, Clydebank	
Area Affected	0110110	
Tree Species		



Tree Preservation Order No.12 - Registered by West Dunbartonshire Council		
Name	Rockbank Place, Hardgate	
Date of Execution	21 st May 2010	
Date of Confirmation		
Land Affected		
	the Hardgate roundabout.	
Area Affected	0.20 1.6	
Tree Species		

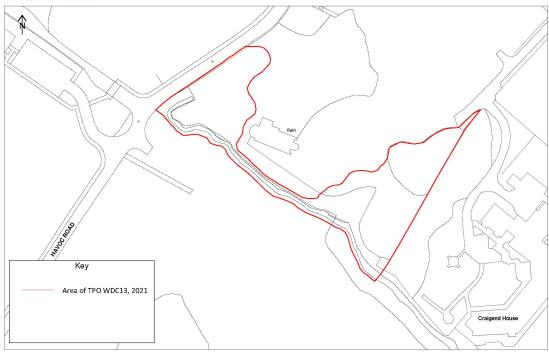


WDCTPO12 Scale 1:1250 NS 507 2NW	
----------------------------------	--

Tree Preservation Order No.13 - Registered by West Dunbartonshire Council		
Name	Brucehill Cliffs, Havoc Road, Dumbarton	
Date of Execution	24 th September 2021	
Date of Confirmation	2 nd March 2022	
Land Affected	land to the north of the cliff, at Brucehill, Dumbarton and immediately east of Havoc Road, up to Craigend House, Dumbarton. a Affected 0.48 ha	
Area Affected		
Tree Species		

West Dunbartonshire Council Title : Brucehill Cliffs Tree Preservation Order WDC13, 2021

Map Ref : NS3875NW Map No :
Date : 20/09/2021 Scale : 1:1000 Reproduced by permission of Ordnance Survey on behalf of HMSC. (C) Crown copyright and database right 2019. All rights reserved. West Dunbartonshire Council OS License Number 100020790.



WDCTPO13	Scale 1:1000	NS 3875 NW